MORDOVO -2021-1

TABLE OF CONTENTS

MESSAGE TO INVESTORS

1. GENERAL INFORMATION ABOUT THE MUNICIPAL DISTRICT

1.1 Geographical location. Territorial area. Climatic conditions1.2 Resource potential1.3 Environmental situation

1.5 Environmental situation

2. POPULATION AND SOCIAL SPHERE

2.1 Population size and structure of the labor resources

- 2.2 The social characteristics of the population
- 2.3 Health care
- **2.4 Education**
- 2.5 Physical culture and sport

3. INFRASTRUCTURE CAPACITY

- **3.1 Transport system**
- **3.2 Telecommunications**
- **3.3 Electric power supply**
- 3.4 Gas supply
- 3.5 Water supply

4. ECONOMIC SITUATION

- 4.1 The proportion of district in the regional socio-economic indicators
- **4.2 Agriculture**
- 4.3 Industry
- **4.4 Construction sector**
- 4.5 Innovations
- 4.6 Tourism
- 4.7 A list of the most significant companies

5. INVESTMENT ADVANTAGES

6. Information about free land areas, unclaimed (partially demanded) industrial objects suitable or partially suitable to build of investment areas and new production facilities on the territory of Mordovsky distict

7. MANAGEMENT TEAM AND CONTACTS



MESSAGE TO INVESTORS



Dear ladies and gentlemen! I am glad to welcome you on behalf of the Administration of Mordovsky district on the pages of the project "Investment passport of Mordovsky

District" information transparency of which is one of the important factors of the investment attractiveness of the district.

The main resource of district an attractive for investors is the fertile land, so traditionally the basis of economic development is a diversified agriculture, food and processing industry. The favorable climate, natural resource wealth, the availability of the rail network, roads, including roads of federal significance, contribute to the development of these industries. We are interested in attracting direct investments, which are oriented on the development of industrial enterprises, the creation of clusters and production chains. The active investment policy of the district administration creates favorable conditions for long-term investment.

> With best regards and wishes of mutually beneficial cooperation Sergei Mann, head of Mordovsky district





GENERAL INFORMATION ABOUT THE MUNICIPAL DISTRICT

GEOGRAPHICAL LOCATION

Mordovsky district has a favorable geographical position. Located on the Oka-Don plain, it occupies the southwestern economic zone of the region and is situated south-west of the regional center within 1.5 - 2 hours of its transport accessibility. Territory – 1455 KM2 The administrative center of the district is Mordovo. Settlement has transport connections to the regional center - Tambov sity (distance - 100 km). Distance to major cities of the Russian Federation: St. Petersburg - 1150 km, Moscow -600 km, Volgograd - 650 km, 470 km of Saratov, Ryazan - 440 km, Voronezh - 140 km, Lipetsk 140 km.

Mordovsky district - municipality, consisting of urban and rural settlements, united by a common territory.

The district consists of 7 municipal units: 2 possovets and 5 selsovets. The district has 2 urban-type settlements - pgt Mordovo and pgt Novopokrovka and 78 rural settlements.







CLIMATIC CONDITIONS

Mordovsky district is located in a temperate climate zone, and is part of the continental climatic region of the East European Plain.

The climate is temperate continental. The temperature of the warmest month July averages + 20.6 ° C, the coldest - January - 10.6 ° C. The average annual rainfall is 457 mm, with the largest number of them in July, the lowest - in March.- в марте.

Good climatic conditions determined the specialization of the economic base of the district. Agriculture is the leading sector of the region's economy.





RESOURCE POTENTIAL

The district is located in the forest steppe zone with a temperate continental climate, characterized by steppes and separate forest areas.

The main treasure of the region, its main natural potential - a fertile black soil. According to soil zoning, Mordovsky district is part of the Mid-Russian province of moderate chernozems. In the area are the most common typical powerful black soil, leached chernozem, meadow chernozem and floodplain soils with the presence of other types of soils почв.

Land Fund of the district includes 145.5 thousand hectares, its structure is dominated by agricultural land (133,4 thousand hectares or 91,68%).

The earth's forests are 124 hectares.

Mineral resources of the district are presented by construction materials: clay and loam, suitable for the production of red bricks and sand. Water resources of the district represented by surface and underground springs.

The district occur only small rivers, the largest of which – the Bityug river and its tributaries Chemlyk, Ploskusha, Small Ertil.

Surface waters are represented by ponds and lakes. Most ponds are concentrated near populated areas.









ENVIRONMENTAL SITUATION

Territory of the in Mordovsky district generally is characterized by relatively favorable state of the environment with a moderate level of human impact on the environment of agriculture, industry and transport.



POPULATION AND SOCIAL SPHERE



POPULATION SIZE AND STRUCTURE OF THE LABOR RESOURCES

The resident population of the district is estimated as at 01.07.2021 is 14,9 people, including men – 7,0 people, women – 7,9 people. Population density (per 1 sq. km) – 10,28 people. The district center is home to 5,6 people, or 36% of the district population.

The labor force on 01.07.2021 year is 9,6 thousand people or 63,5 % of the population of the district. The structure of employment prevailing in the economy, indicates the specifics of the development of the district. The number of workers employed in agriculture in 2021-1 amounted to 43,7% of the number employed in material production and 27,6% of the employed population in the economy.



Sectoral structure of employment

Indicators	Total number	%
Employed in the economy	8090	100.0
Employed in the material production sectors in total:	6407	79,2
industry	303	3,7
construction	170	2,2
agriculture	4056	50
communication	256	3,2
trade, public catering, procurement, logistics and sales	1418	17,5
transport	41	0,5
in other industries	163	2.0
Employed in non-production sectors in total:	1683	20,8
education	480	5,9
culture and arts	84	1,1
health care, physical culture and social care	435	5,4
housing and communal services, and non-productive types of public services	182	2.2
finance, crediting, insurance, pension provision	180	2,3
management	149	1,9
other	173	2.1

Labour market and employment of district population

Indicators	2017	2018	2019	2020	2021-1
Population size of working age (thousand pers.)	8,6	8,4	7,9	7.9	7.8
Number of employed per unit of occupied territory (pers. / Sq. Km)	5.6	5.6	5.6	5.6	5.6



The social characteristics of the population

In 2021 first part maintained positive growth dynamics of key indicators characterizing the level of living of the population: total nominal money income of population average monthly wages, pensions.

For the working population is the main source of income is wages. In 2021 -1, according to preliminary data the average monthly nominal wage per employee was in the amount of 30839 rubles and increased compared to the previous year by 12.0%.

Social characteristics will not be complete without taking into account indicators of cultural institutions availability for population. The organization and implementation of cultural, reasonable, useful, creative recreation of the population is provided by 3 cultural institutions and 40 branches:

- Municipal budgetary institution of culture "Culture and recreation center" of Mordovsky district, 15 rural houses of culture, 3 rural Club, 1 recreation House and District Local History Museum;

- Municipal budgetary institution of culture "Mordovskaya central district library", 1 Children's Library, 19 rural libraries;

- Municipal institution of supplementary education "Mordovskaya children's art school"

Actual availability in 2021 -1 for clubs and club type institutions amounted of 125% from normative need, for libraries -100%.





HEALTH CARE

The district healthcare institutions are represented by hospital complex, multi-united hospital with a maternity home and clinic. In addition to the hospital structure includes the 4 branches (medical, pediatric medical areas, areas of general practitioners, nursing care beds) and 20 medical stations. Staff consists of 385 people, including 41 doctors (1 doctor - the highest category and 22 doctor - the first category). The hospital has the latest modern diagnostic equipment: digital X-ray system and fluorography system, ultrasound and endoscopic equipment, laboratory, functional diagnostic equipment, etc.

The clinic can accept 384 visits per shift. Available specialists: therapist, endocrinologist, neuropathologist, otolaryngologist, ophthalmologist, obstetrician-gynecologist, surgeon, dermatologist, TB doctor, doctor in the department of functional diagnostics, physician radiologist, physician ultrasound





EDUCATION

The operation of the educational system of the district focused on the goals and the solution of actual tasks determined by the state, regional and municipal policy in the sphere of education, directions of the priority national project "Education", the integrated project of education modernization, modern model of education, the Presidential initiatives – a new educational strategy "Our new school", the main goals and directions of socio-economic development of the district.

The education system of the district presents:

2 basic secondary General education schools with 11 branches, the number of students which is 1170 people;

4 pre-school educational institutions that attend 509children.

2 additional education institutions/. The number of preschool children covered by various types of additional educational services increased.



In the first half of the year ,15 mass sports events were held in the Mordovian district, in which 970 participants took partINVESTMENT PASSPORT MORDOVSKY DISTRICT OF THE TAMBOV REGION



PHYSICAL CULTURE AND SPORT

For the development of physical culture and mass sports, the organization and holding of official sports and recreation and sports events in the district, there are 92 sports facilities, including 10 sports halls, which is 62.5% of the normative need, 68 planar sports facilities – 107.4% of the normative need and 13 adapted premises. The share of the population systematically engaged in sports as of 01.07.2021 was 46.7%. Active sports life in the district has a positive effect on the performances of our athletes in the region. In the Mordovian district for the 1st half of 2021, 34 sports and mass events were held, in which 1070 participants took part. Currently, the sphere of culture in the district is represented by 3 district institutions: Municipal budget cultural institution "Center of Culture and Leisure" of the Mordovian district and 20 of its branches;

Municipal budget cultural institution "Mordovian Central District Library" and 20 branches;

Municipal budgetary institution of additional education "Mordovian Children's Art School".

On the basis of district and rural cultural institutions, 203 (the number of students – 2260 people) club formations and amateur art circles and creative collectives are working, 94 (the number of students – 1118 people) of them are for children and youth. 6 collectives have the title of "People's" and 1 - "Exemplary".

In the 1st half of 2021, a severe epidemiological situation persisted in the district. This made it possible to bring new forms of work with the population to a higher level. Most of the events were held online in various social networks. Over the past period, about 2000 events were held, including online. These events were attended and viewed in social networks. by more than 300 thousand people, which is twice as much as in

the same period last year





INFRASTRUCTURE CAPACITY

TRANSPORT SYSTEM

The district is crossed by a Federal highway "Moscow–Voronezh" to a length of 55 km, Base road network (regional significance) - 88.2 km municipal roads - 658.4 km.

In the southern part of Mordovsky district is a railway Gryazi-Oborona-Povorino (with station "Oborona") and a dead-end segment - Oborona-Ertil, which made transport links District with the other economic regions of Central Russia and the Volga region. The length of railway lines within the borders of the district - 43 km.

Modern Mordovo - is transport hub linking the Mordovsky district with all Tambov region, and also with the Lipetsk and Voronezh regions.

Passenger transportation provides by MR MUP "ATP" on 8 routes. At present and in perspective district is provided by gas stations and repair vehicles businesses.

Bus routes equipped with enclosed bus stops, in the regional center there are bus station.





ELECTRIC POWER SUPPLY



Electric supply of district is produced from the power branch of PJSC "IDGC of Center" - "Tambovenergo". The main source of power supply is a substation of 110/35 / 10kV located in pgt Mordovo. In addition, the district has substations 35 / 10kV - Pavlovskaya, N.Sergeevskaya, Shulginskaya, Ivanovskaya, Lavrovskaya, Chernyayevskaya, Aleksandrovskaya

TELECOMMUNICATIONS





The district has 25 postal offices.


The main operator of telecommunication services market is OAO "Rostelecom". At the moment in the district operates a telephone exchange center mounted capacity of 4742 nu mbers. More than 1250 customers have high-speed Internet access.

The rapidly growing number of mobile phone users. The district has 10 towers of mobile operators, "Tambov GSM", "MTS", "Beeline", "Megaphone", "Tele-2", which allows to provide stable reception and transmission of calls from mobile phones.

Developing broadcasting based on satellite dishes, spreads, cable and digital television. There are new communications technologies: IP-telephony, wireless public Internet access services by «Wi-Fi» technology.



GAS SUPPLY



Gas supply of district customers is made basically by natural gas. The source of gas is Mordovskaya Gas distribution station (GDS). Total length of gas pipelines in the district - 481 km. In the district gasified 5566 households.

District gasification rate is 72,5%.





WATER SUPPLY



Sources of water supply the district are artesian and partially surface water.

Water supply of Mordovo and surrounding settlements provided by the group of water intakes, which are located near the district center. In other areas - used single artesian well with water supply in the water towers or water from wells. Water coming from the artesian well, on the basic parameters complies with GOST.

During the last three years has been actively working on the water supply of rural settlements of the district. Length of water supply networks in the district - 203.6

km.



ECONOMIC SITUATION



The proportion of district in the regional socio-economic indicators

Nº	Indicators	Unit of measure	Tambov Region	Mordovs ky district	Specific weight of district
1	Territory on 01.07.2021	sq.km.	34462	1455	4,2
2	Fixed capital investments	mln. rub.	7091,9	196,6	2,8
3	Commissioning of residential buildings	sq. m	151054	1462	1,0
4	Retail turnover	mln. rub.	46503,3	220,2	0,5
5	Amount of organizations	unit	14798	131	0,9
			015(1	• • • •	1.4
6	Amount of individual businesses	person	21761	293	1,4
7	The average number of employees of large and medium-sized enterprises	person	200519	1959	1,0
8	The number of officially registered unemployed	person	3701	19	0,5



AGRICULTURE

Mordovsky district, mainly agricultural region. Agro-industrial complex and its basic industry – agriculture is a leading sector of the economy of the district.

Currently on the territory of the district there are: 22 agricultural enterprises of all forms of property, 61 farms

The leading branch of agriculture is crop production, which accounts for more than 2/3 of gross output of agriculture. Leading role in crop production of the district is the manufacture of grain, sugar beet and sunflower.





HORTICULTURE


STRUCTURE OF SOWN 2021-1

Specialization	area under	%
	cultivation	
	(ha)	
Area under	107742	100
cultivation - all		
crops - all	60473	56,1
including:		
winter crops	2719	2,5
spring crops	57754	53,6
including:		
wheat	21257	19,7
barley	27169	25,2
oat	352	0,3
peas	2814	2,6
buckwheat	313	0,3
corn / grain	5849	5,5
Technical crops - all	43110	40,0
including:		
sugar beet	13315	12,4
sunflower	22683	21,0
soybean	5528	5,1



ANIMAL HUSBANDRY

At the 01.07.2021, there are 5634 cattle heads, including 1830 cows, 2066 pigs, sheep and goat 3335goats in the district.





INDUSTRY

Industrial production of the district is represented by enterprises of food industry, processing agricultural products/



The most important industrial enterprise of the district – Creamery JSC "Novopokrovsky" (the main products: natural cheese, butter). A wide assortment of products with excellent gustatory qualities, are in demand not only in the region but also the European part of Russia.



JSC "Mordovsky Elevator", which produces flour of premium and first grade, is a large Elevator and warehouse complex and plays an important role in the development of grain production of the district.

> Produced: cheese 1824 tons, butter 106 tons, flour 919tons, brick 394 thousand pieces.

CONSTRUCTION SECTOR



The volume of investments in fixed capital at the 01/07/2021 amounted to 16118.2 billion rubles.

Work finished on the reconstruction of the building of the Oboroninskaya secondary school for 598 pupils;

4 families under the subprogram "Youth - Affordable Housing" received funds to purchase housing in the amount of 3.2 million rubles.

Gasified 7 households (0,77 million rubles). 1 production facility was gasified for the sum of 1800 thousand rubles. 16 residential buildings with a total area of 1,462 square meters were put into operation





INNOVATIONS

Agricultural enterprises of the district are widely used advanced, less costly technologies of cultivation of crops with the use of modern agricultural machinery, mineral fertilizers, chemical plant protection, new varieties and hybrids.

District administration pays special attention to the implementation of innovative processes in educational institutions.










TOURISM

There are conditions for the inclusion of the Mordovsky district in interregional routes of pilgrimage tourism and opportunities for the development of rural tourism.

Michael the Archangel Church with a porcelain iconostasis located in Mordovo is a unique national treasure. It is an object of historical and cultural heritage, which is the greatest interest as an object of cultural tourism.

In Mordovo opened and successfully operates a museum named after the poet-countryman Vyacheslav Bogdanov.



INVESTMENT PASSPORT



MORDOVSKY DISTRICT OF THE TAMBOV REGION

A LIST OF THE MOST SIGNIFICANT COMPANIES

	SI UF INE MUSI k	JUNIFICANI	COMPANIES	
Company name	Post Address	Phone number	Name of manager	Business field
OOO "Dina" (limited liåbility company)	Tambov region, Mordovsky district, Borisovka village	8 (47542) 3-13-31 8 (47542) 3-14-49		production of agricultural - products
OOO "RASSVET"	Tambov region, Mordovsky district, Shmarovka village	8 (47542) 6-41-22	Durakov Aleksandr Alekseyevich	production of agricultural products
OOO "Slavyanka"	Tambov region, Mordovsky district, Kozminka village	8(47542) 6-33-44	Glebov Vladimir Anatolevich	production of agricultural products
SHPK "Serp i Molot" (integrated agricultural production centre)	Tambov region, Mordovsky district, Shulgino village	8(47542) 2-50-04	Gordeyeva Zoya Vasilevna	production of agricultural products
SHPK "Rodina"	Tambov region, Mordovsky district, Lavrovka village	8(47542) 7-73-32	Andreyev Vladimir Anatolevich	production of agricultural products
OOO "Voskhod"	Tambov region, Mordovsky district, Ploskoe village	8(47542) 7-71-46	Leonov Oleg Anatolevich	production of agricultural products
AO "Mordovoagropromkhi mia" (open joint-stock company)	Tambov region, Mordovsky district, Mordovo urban-type community, Tehnicheskaya street 69	8(47542) 3-19-47	Mann Andrey Sergeyevich	production of agricultural products
AO "Mordovoagropromsna b"	Tambov region, Mordovsky district, Mordovo urban-type community	8(47542) 3-19-82	Tishkov Aleksandr Vasilevich	production of agricultural products
AO "Mordovsky elevator"	Tambov region, Mordovsky district, Mordovo urban-type community, Leninsky prospect 175	8(47542) 3-17-50	Tarabrin Viktor Petrovich	harvesting of agricultural products
AO Creamery "Novopokrovskiy"	Tambov region, Mordovsky district, Novopokrovka urban-	8(47542) 3-82-15	Filippov Dmitriy Valentinovich	processing



INVESTMENT ADVANTAGES

Key perspective directions of development of the economic base of the district:

- reconstruction and development of processing industries;
- diversification of the agribusiness industries

INVESTMENT POTENTIAL

Priority areas for investment in district:

PROCESSING INDUSTRY:

- construction of mixed fodder plant;
- construction of a complex for deep processing of grain;
- construction of alcohol products plant

AGRICULTURE :

- construction of cattle-breeding complex with meat processing;
- construction of dairy complex;
- sheep breeding development

CONSTRUCTION:

- construction of affordable housing in settlements of the district with the modernization of existing communal infrastructure;
- complex housing development

HOUSING AND COMMUNAL SERVICES:

- communal complex internal integration

TOURISM:

- hotel construction



Information about free land areas, unclaimed (partially demanded) industrial objects suitable or partially suitable to build of investment areas and new production facilities on the territory of Mordovsky distict

Name	Location	Area (ha.)	Form of ownership	State of of documents	Possible types of economic activity	Brownfield (description)	Greenfield (description)	Conditio n of infrastru cture
industrial and	OGUP «Mordovsk oye» (blind alley)	15,0 ha.	state property	No land use documentatio n	Industrial developmen t		New construction	No infrastru cture
industrial and	OGUP «Mordovsk oye» (blind alley)	1,306 ha.	municipal property	cadastral registration 68:08:292900 1:13	Industrial developmen t	Object of other activities used in the past		No infrastru cture
industrial and other special purposes	OGUP «Mordovsk oye» (blind alley)	ha.	state property	cadastral registration	Industrial developmen t		New construction	No infrastru cture
industrial and	OGUP «Mordovsk oye» (blind alley)	0,7078 ha.	state property	cadastral registration	Industrial developmen t		New construction	No infrastru cture
Lands of residential settlements	Shulgino village, Sadovaya street 29	0,5589 ha.	municipal property	cadastral registration 68:08:111301 0:050	Hotel services	Object of other activities used in the past		No infrastru cture
Lands of residential settlements	Mordovo	44,1 ha.	municipal property	cadastral registration 68:08:161400 1:3	Integrated developmen t for housing construction		New construction	No infrastru cture

			1. General information
	1.1.	Site type (short description)	Flat area
	1.2.	Cadastral number	68:08:2929001:13
	1.3.	Form of ownership of of land and	municipal property
		buildings (ownership, lease, other)	
	1.4.	Legal (post) address	393600, Tambov region, Mordovo, Kommunalnaya street, 46
	1.5.	Contact Person	Satalkin Oleg Aleksandrovich
	1.6.	Official position	deputy head of district administration
	1.7.	Phone	8(47542)31384 8-910-851-05-16
	1.8.	Fax	8(47542)31473
	1.9.	Email	oleg.satalkin@yandex.ru
	1.10.	Web site	http://r42.tmbreg.ru/
			2. Site location
	2.1.	Address of site	Tambov region, Mordovsky district, Mordovo, (blind alley)
	2.2.	Location on the site of the	No
		operating organization	
	2.3.	In city boundaries	Within the borders of the settlement
	2.4.	Distance from Tambov, km	86
	2.5.	1	No
		cultural heritage (monuments of	
		history and culture), directly to the	
		objects of cultural heritage	
	2.6.	Distance to highway, km	0.65
	2.7.	Distance to the railway station, km	2.5
	2.8.	Distance to the airport, km	86
	2.9.	Nearby facilities (industrial,	Sugar Plant (under construction) 0.2 km
		agricultural, and other), and the	
		distance to them, km	
	2.10.	Distance to the closest dwelling	0,85
		houses, km	
		3. Char	acteristics of the investment site
	3.1.	Area, ha	1,3062
	3.2.	Buildings and structures (list)	4 dilapidated building
	3.3.	Possibility of expansion	no
	3.4.	Category of land	industrial land
	3.5.	Functional area	industrial
	3.6.	Fence	no
Γ	3.7.	Relief, type of ground (flat, sloping	flat
L		terraced, ledges)	

3.8.	Curren	nt use of th	ne site		Not used Industrial production, services 4. Infrastructure						
3.9.	Estim	ated use of	f the sit	e							
Deres		A	:1:4	LL. it . C	1		T.	(h. D)	1.:1:4- T)	
Resourc	e	Availat	bility	Unit of measure	Powe	er	Distance to site, m	of inc the p	-	Possibility of th eriodic shutdov	
Water suppl	y	Water tov water wel		cu. m / year			on the territ of the site				
Electric sup	olv			kW	100 k	W	0.15 km				
Heating syst				Gcal / h							
Sewage syst	em			cu. m / year							
Gas supply		yea		cu. m / year	High-pre gas pipe		0.6 km				
Steam suppl				bar							
Sewage treat	ment			cu. m / year							
Compressed	air			cu. m / year							
* Available	comm	unal infra	structu	re (water, e	lectricity)						
				5. Co	mmunicat	tions a	nd territory				
5.1. Roads (hard	surface				
5.2. Railway	' line ((type of co	oating, l	length, etc.)		no					
5.3. Telecon other)	ımuni	cation net	works (no					
					<u> </u>		tures on site				
NI °	ne	Area,	Numb	er of floors		ıng ht, m	• •	completion rate (% or	Year of construction	1 .	
Name of a object		sq.m.					constructio c ns	otherwise)	n and an estimation the curren state	n	
	;						constructio c	otherwise)	estimation the curren	n	
object 4 dilapidatec	d build	ling			es (popula		constructio c		estimation the curren state	n	
object	d build	ling prdovo - 59	900, No	vopokrovk	es (popula a - 1700.	ntion of	constructio ons	settlemen	estimation the curren state ts)	n	
object 4 dilapidated Population	l build of Mo	ding prdovo - 59	900, No 8. Tern	ovopokrovk ns of the ac	es (popula a - 1700. equisition	ntion of (use) of	constructio c ns f the nearest f the site (bu	settlemen	estimation the curren state ts)	n	
object 4 dilapidatec	l build of Mo	ling ordovo - 59 (purchase	900, No 8. Terr 9) of site	ovopokrovk ns of the ac	es (popula a - 1700. equisition	ntion of	constructio c ns f the nearest f the site (bu	settlemen	estimation the curren state ts)	n	

Site #2		
		1. General information
1.1.	Site type (short description)	Flat area
1.2.	Cadastral number	-
1.3.	Form of ownership of of land and	municipal property
	buildings (ownership, lease, other)	
1.4.	Legal (post) address	393600, Tambov region, Mordovo, Kommunalnaya street, 46
1.5.	Contact Person	Satalkin Oleg Aleksandrovich
1.6.	Official position	deputy head of district administration
1.7.	Phone	8(47542)31384 8-910-851-05-16
1.8.	Fax	8(47542)31473
1.9.	Email	oleg.satalkin@yandex.ru
1.10.	Web site	http://r42.tmbreg.ru/
		2. Site location
2.1.	Address of site	Tambov region, Mordovsky district, Mordovo, (blind alley)
2.2.	Location on the site of the	No
	operating organization	
2.3.	In city boundaries	Within the borders of the settlement
2.4.	Distance from Tambov, km	86
2.5.	Location in the protection zone of	No
	cultural heritage (monuments of	
	history and culture), directly to the	
	objects of cultural heritage	
2.6.	Distance to highway, km	0.95
2.7.	Distance to the railway station, km	2.8
2.8.	Distance to the airport, km	86
2.9.	Nearby facilities (industrial,	Sugar Plant (under construction) 0.6 km
	agricultural, and other), and the	
	distance to them, km	
2.10.	Distance to the closest dwelling	1.0
	houses, km	
		acteristics of the investment site
3.1.	Area, ha	15
3.2.	Buildings and structures (list)	no
3.3.	Possibility of expansion	no
3.4.	Category of land	industrial land
3.5.	Functional area	industrial
3.6.	Fence	no

3.7.		, type of grour g terraced, led		flat							
3.8.		nt use of the si		Not use	ed						
3.9.	Estim	ated use of the	site	Industr	ial pro	oducti	on, services	s and other	special pu	urpo	se
				4. I	nfras	truct	ure				
Reso	ource	Availability	Unit of measure	Р	Power		Distance to site, m	n of in the	sibility ncrease power up to)		ossibility of iodic shutd
Water su	pply		cu. m / year						F ••)		
Electric supply			kW	60) kW		0.45 kr	n			
Heating system			Gcal / h								
Sewage s	system		cu. m / year								
Gas supp	ly		cu. m / year	-	High-pressure gas pipeline		0.9 km	1			
Steam su	pply		bar								
Sewage t	reatment		cu. m / year								
Compres	sed air		cu. m / year								
* Availał	ole comm	unal infrastruc	cture (water, el	ectricity	y)						
			5. C	ommun	nicatio	ons ar	nd territory	,			
-		f coating, leng				no					
	-		g, length, etc.)			no					
5.3. Teleo other)	communi	cation networl	ks (telephone, 1			no					
				U			ures on site				
		Area, Nu sq.m.	mber of floors		Ceiling neight,	m	Type of wall constructio ns	Completio rate (% or otherwise	construc	ctio an ion	As used in present otherwise
			[000 (o	the meaning	a office a	(ta)		
Dogolati			luman resour			on of	the nearest	settlemer	us)		
Populati	on of Mo		Novopokrovka			~ ~) - 4					
0.1		8. Terms of the acquisi terms (purchase) of site						uy, rent, e	ic.)		
		×	<i>,</i>			purch	iase				
	_	rice of rent	h the activity		Consc	non la la		hourda	and code-	tre 1	mlom
the	site (surv	veying, cadastr	h the acquisition and plan drafting		opog	aphie	e surveying,	ooundary	anu cadas	ural j	pian
boundary, etc.)											



MANAGEMENT TEAM AND CONTACTS



The head of the district S.V. Mann Tel. 8 (47542) 3-13-91



Deputy head of administration of Mordovsky district S.V. Koveshnikov Tel. 8 (47542) 3-18-36



Deputy head of administration of Mordovsky district C.A.Polynin Tel. 8 (47542) 3-12-76



Deputy head of administration of Mordovsky district O.A. Satalkin Tel. 8 (47542) 3-13-84



Administration of Mordovsky district

Address: 393600, Tambov region, Mordovo, Kommunalnaya street, 46 Official website: <u>http://r42.tambov.gov.ru</u> E-mail address: <u>post@r42.tambov.gov.ru</u>

> Investment commissioner Satalkin Oleg Aleksandrovich 8(47542) 3-13-84 8-910-851-05-16

E-mail address: oleg.satalkin@yandex.ru